FIELD JOURNAL

Point Arena-Stornetta Lands & Marine Protected Areas



(

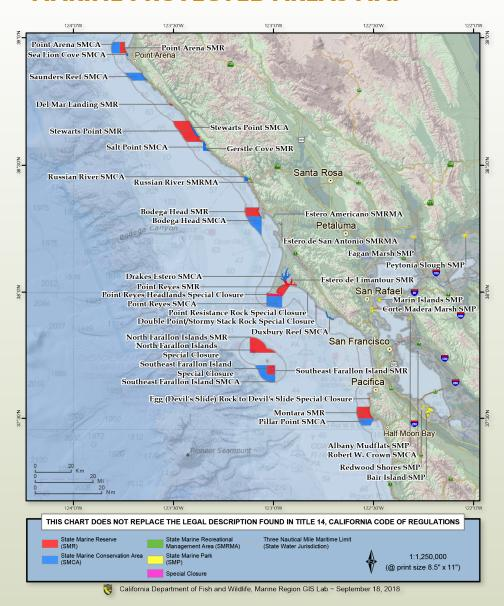
Student name:

(

POINT ARENA-STORNETTA LANDS MAP



MARINE PROTECTED AREAS MAP









LAND ECOSYSTEM DRAWING

How many land plants and animals can you identify in this drawing? How many have you seen on the trail? What colors would you choose to accurately represent these plants and animals?



MARINE ECOSYSTEM DRAWING

How many ocean plants and animals can you identify? Have you seen any of these when hiking on the bluffs or exploring tidepools? What colors would you choose to accurately represent these plants and animals?











(









(

TRAIL BINGO

This is to be played while hiking on the Point Arena-Stornetta Lands. Look out for these landmarks, animals, plants and more. Try to get four in a row or try to find them all!

















Field study journals produced by ACORN Partners in Education through the Marine Protected Area (MPA) Outreach and Education Small Grants Program administered by Coastal Quest.

www.acornpartnersineducation.org

