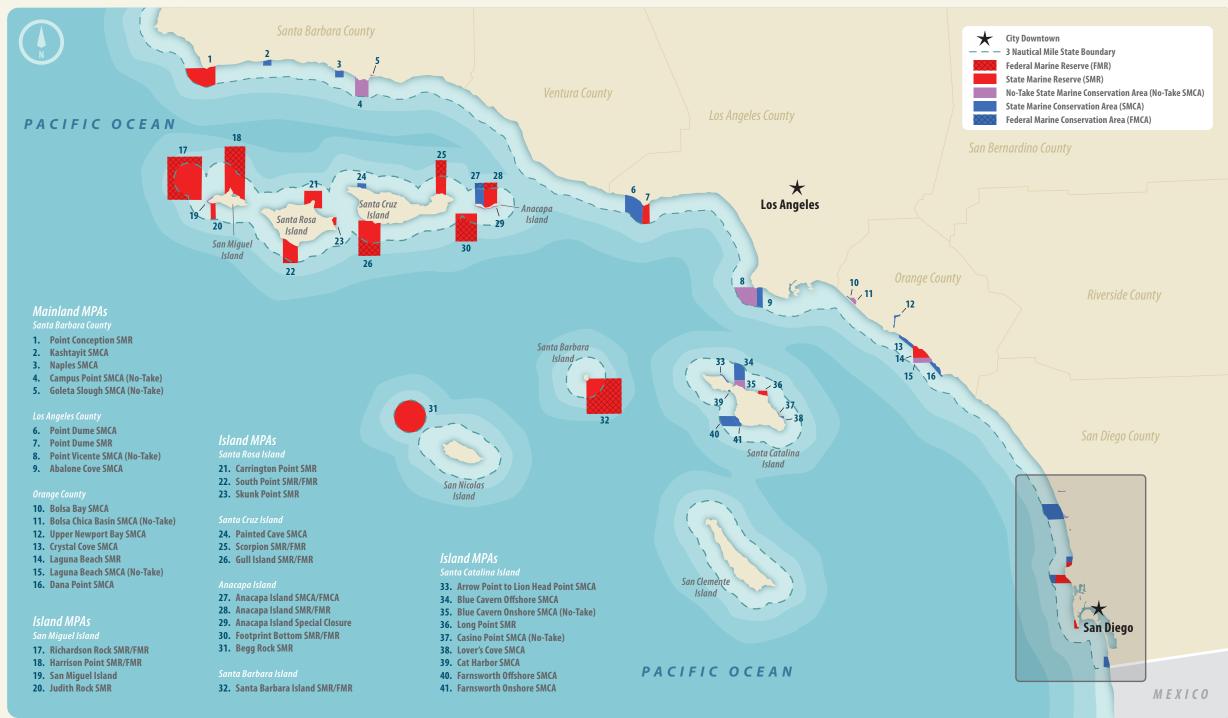

# Southern California's MPAs





# Marine Protected Areas (MPAs)


protect the diversity and abundance of marine life, the habitats they depend on, and the integrity of marine ecosystems. The Marine Life Protection Act recognizes that a combination of MPAs with varied amounts of allowed activities and protections (marine reserves, marine conservation areas, and marine parks) can help conserve biological diversity, provide a sanctuary for marine life, and enhance recreational and educational opportunities. MPAs can also provide scientific reference points to assist with resource management decisions, and protect a variety of marine habitats, communities, and ecosystems for their economic and intrinsic value, for generations to come.

## **Potential benefits of MPAs:**

Increase in the total number of fish: Higher density = more sea life



Increase in the average size of fish: Increase in biomass = bigger and more abundant sea life



More and bigger sea life = a healthier ocean

### There are 11 MPAs

Cabrillo

established in San Diego County that fall under three categories:

### **State Marine Reserve (SMR)**

Take, damage, injury, or possession of any marine resource (living, geological or cultural) is prohibited. Non-Consumptive recreational activities are encouraged.



In San Diego County (See Map): Matlahuayl South La Jolla

# No-Take State Marine Conservation Are

No-Take of any living, geologic, or cultural resource is allowed, EXCEPT for take incidental to specified activities permitted by other agencies.



In San Diego County (See Map): Batiquitos Lagoon San Elijo Lagoon Famosa Slough

## **State Marine Conservation Area (SMCA)**

Take, including fishing/harvest of some marine/resource is permitted. Some consumptive recreational and commercial activities are allowed at specific locations.



In San Diego County (See Map): San Dieguito Lagoon San Diego-Scripps Coastal South La Jolla Tijuana River Mouth

## **San Diego County**



#### Tidepooling!

For a more engaging experience with marine organisms, plan a day for tidepooling! During low tide look for pools of water forming in rocky intertidal zones. Enjoy and explore these areas, but remember that removal and disturbance (including touching) are prohibited. For more tidepooling guidelines check out the "Good Tidepooler Rules.



#### The "Good Tidepooler Rules"

Follow these guidelines to minimize your impact on tidepool organisms and habitat:



ever remove animals, shells or rocks from the tidepools



Walk gently, taking care not to step on plants or animals



Never pick up animals; observe them where they are



ver turn over rocks



WILDCOAST is an international team that conserves coastal and marine ecosystems and wildlife. California's network of marine protected areas spans from the Oregon border south to Mexico and covers 16% of the state's ocean resources.

management of these globally significant MPAs. Through public engagement, policy development, monitoring and education, we are making sure that California's coastline and marine environment is as spectacular in the future as it

### For more information, please visit: wildcoast.org









# TO REPORT VIOLATIONS IN ANY MARINE PROTECTED AREA CALL

1-888-334-CalTIP (888-334-2258) For detailed maps and regulations visit: www.wildlife.ca.gov/MPAs This guide was made possible through generous support by the County of San Diego's Neighborhood Reinvestment Program and the Ocean Protection Council's MPA Collaborative Network Small Grants Program.

• General coordination: Mariaesther Diaz & Cory Pukini • Scientific Information: WILDCOAST • Graphic Design: Rafael Rios • Illustrations: Sergio de la Rosa • Cover & back cover page photography: Ralph Pace Copyright © 2018, WILDCOAST







